

A new strategy for aeromagnetic survey merging and application to Greenland

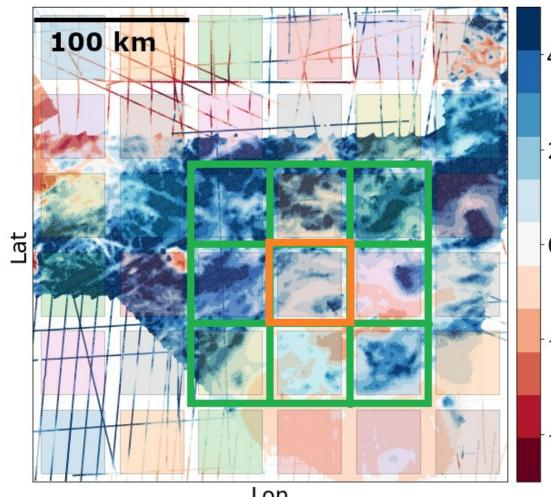
Introduction

We present a new approach to process large aeromagnetic surveys with a block-wise equivalent layer approach. The new technique is applied to Greenland, where a large number of aeromagnetic surveys exist. Processing the entire data base (ca. 1.6 Million data points) at once is numerically expensive, and challenging to account for the highly variable data coverage and resolution.

Fig. 1: aeromagnetic data of Greenland with good data coverage on coastlines and bad data coverage in the central. The black box shows the example area in southern Greenland.

Block-wise Inversion

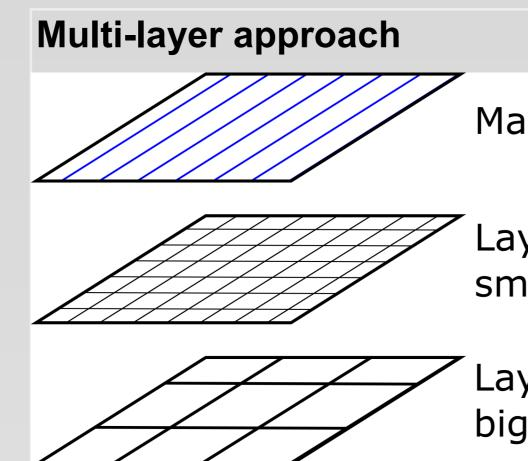
The basis of our approach is an iterative linear inversion of equivalent sources with Tikhonov regularization. We replace a regular grid of dipoles at a constant depth and invert for the dipole strength, that best explains the measured data. Purely induced magnetization is assumed. The processing is carried out in blocks and the block size as well as spacing and



depth is decreased iteratively.

Fig. 2: We define blocks of specific size with a central block as near field (orange) and the directly sur--200 rounding as far field (green). Points beyond these blocks are assumed -400 to be neglectable.

J. Freienstein¹, W. Szwillus¹, B. Heincke², Y. Dilixiati¹, J. Ebbing¹ ¹ Institute of Geosciences, Christian-Albrechts-University Kiel ² GEUS-Geological Survey of Denmark and Greenland, Copenhagen

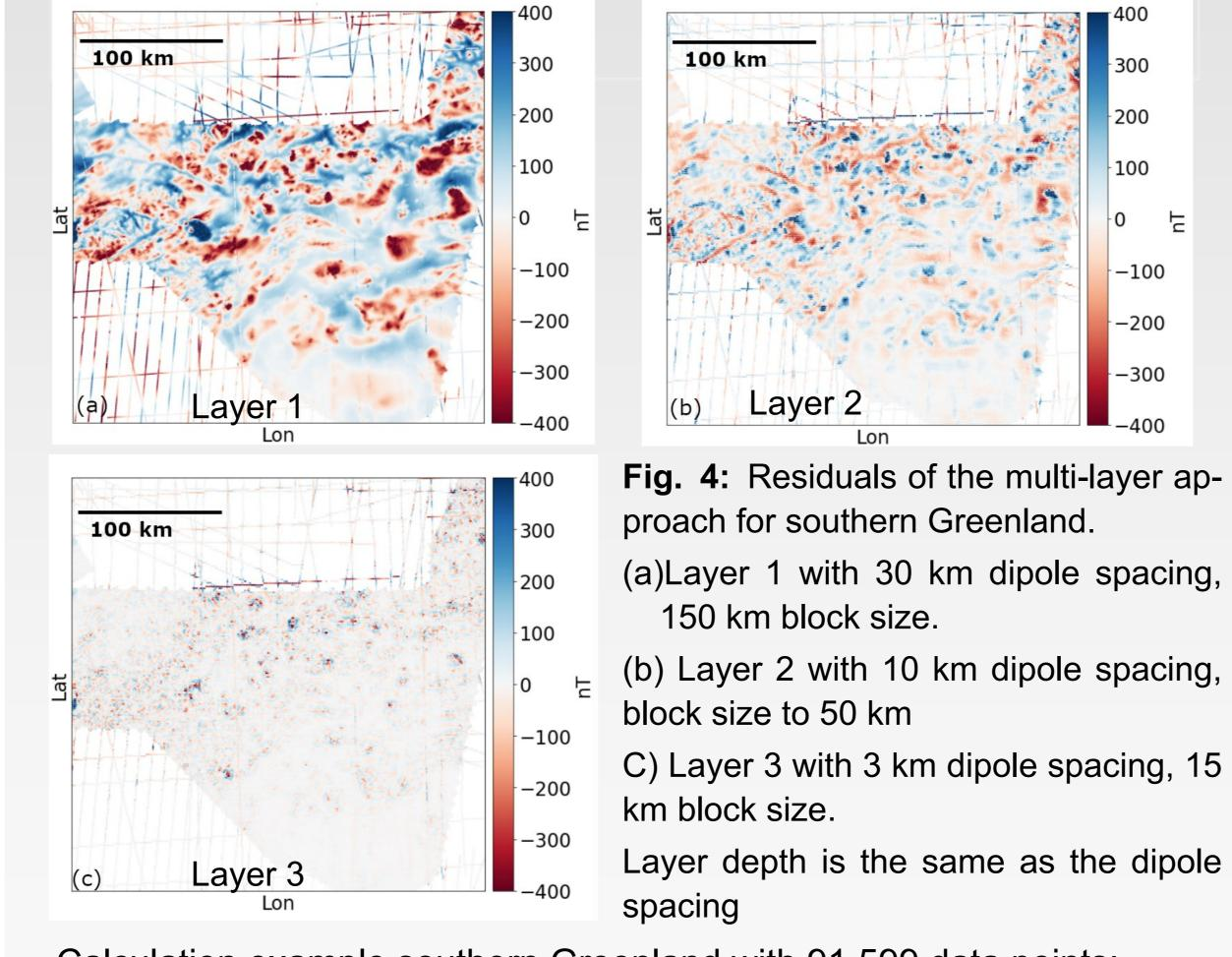


Magnetic data

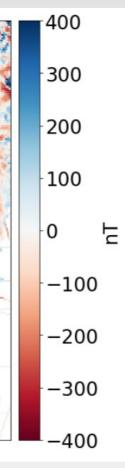
Layer 2 small spacing

Layer 1 big spacing Fig. 3: Concept of the multilayer approach to represent different wavelengths of the magnetic data. We start with a layer with big spacing and applying a layer with small spacing to the residuals of the previous step.

The first step of the multi-layer approach only accounts for largescale structures, leading to high residuals. As the spacing is reduced, the residual amplitude decreases and becomes more spatially confined.



Calculation example southern Greenland with 91 599 data points: Our approach: RMS 74.9 nT time: 91 s Full inversion: RMS 80.5 nT time: 117 s



Advantages

Summary

The new approach ensures both a good representation of the large and small-scale structures as well as reasonable computational costs. Great dipole spacing and depth cannot resolve small anomalies, small dipole spacing and depth has difficulties to fit large scale anomalies. The unblocked Inversion cannot calculate large study areas and struggles with small dipole spacings and depths due to limited memory.

The iterative, blocked inversion by split-

ting allows to effectively merge the diffe-

rent surveys for Greenland. The multi-

layer strategy separates regional

and local sources, leading to an implicit

multi-resolution grid, fit for multiple ap-

plications, e.g. to enhance the sub-ice

Further improvements can be made by

replacing the long wavelength part of

the compilation with corresponding sat-

Outlook

Presently, all blocks are handled with same size and constant dipole spacing and depth in each layer though data coverages varies. This could lead to unwanted effects. A possible solution is to adaptively adjust the dipole spacing according to data coverage.

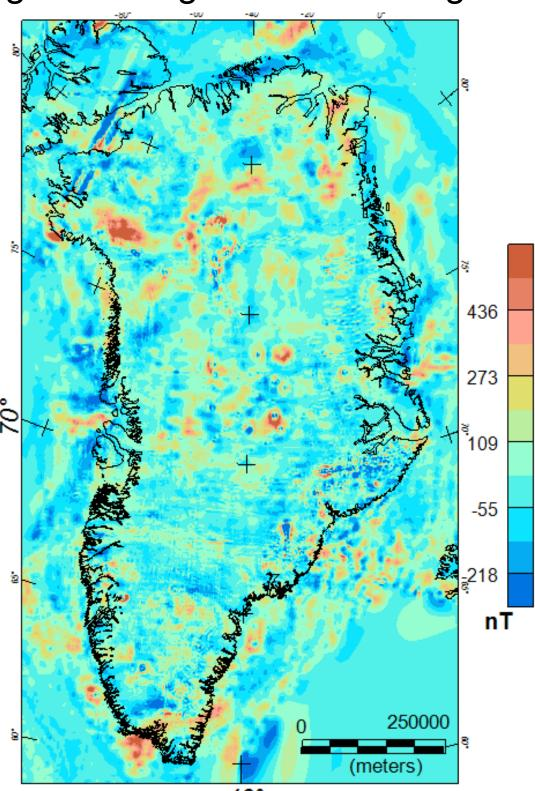


Fig. 5: Final compilation with 30 km, 10 km and 3 km dipole spacing and depth and replacing long wavelength with satellite data

Acknowledgement

ellite data.

geology in Greenland.

This study was funded by the European Space Agency (ESA) as a Support to Science Element (STSE) within the project "3D Earth—A Dynamic Living Planet" and the DFG through the project "GreenCrust - Tracing Greenland's crustal structure under the ice with geophysical inversion and an assessment of geothermal heat flow".





doi:10.23689/fidgeo-5327 Contact: judith.freienstein@web.de

